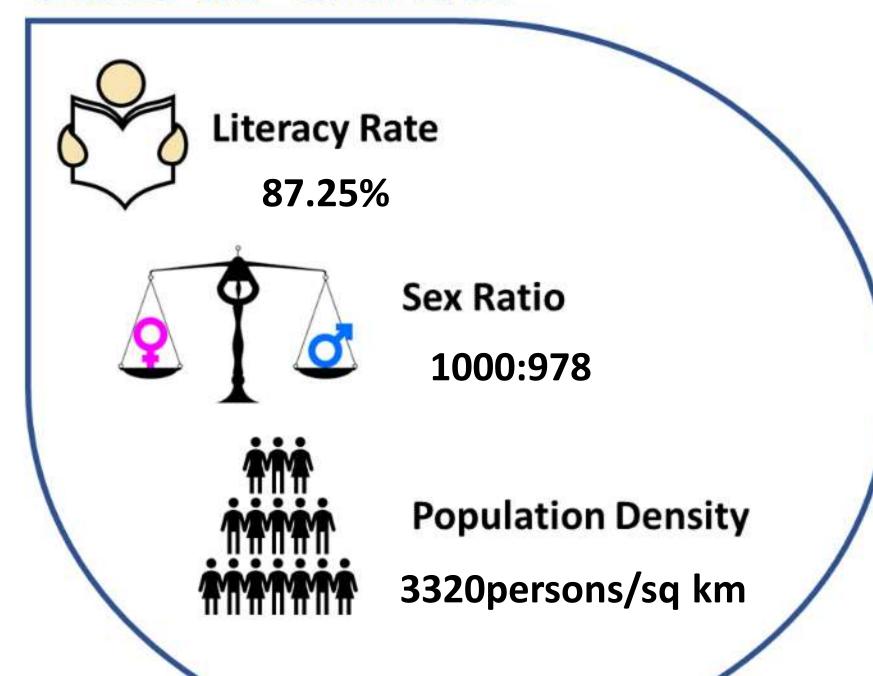


Stats at Glance:









^•

U

Next

1

hapatnam

_

S

Water supply network =515 sq.km

- Consumption = 63 lpcd
- Ground water usage = 7.5 mgd.
- Households with tap water = 71.18
- Total reservoirs = 161
- Total Frequency of water supply is 45 minutes per day.
- Total leakages =40%





HH connected to drainage = 92.29% HH having toilet facilities = 83.58%

- Total length of sewer lines = 18 km
- **Treated sewerage water = 10%**
- Length of tertiary drainage = 750
- ength of primary drainage is 110



ater

- per day (KG)is 0.53
- Door to door collection =40%.
- Collection from HH = Rs 10.
- Total iron dumpers = 500

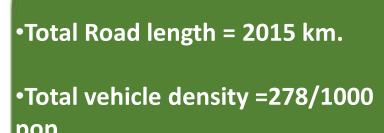


- Reduction in power outages=
- Increase in renewable energy
- Transmission loses = 3.8%









- Average trip length = 4.1
- Average trip rate = 0.82
- •Total number of Buses = 670.
- average speed = 25.25
- Total BRT corridors = 65km.

•Total primary schools=3080

21 girls: 100 boys in schools.

Total Allopathic hospitals = 11

Total beds in Allopathic

Total Primary Healthcare

• Total Ayurvadic Hospitals = 37

hospitals =2813

centers =76

Total teachers = 6358





Public

Ø


Health



Municipal Service Delivery: Visakhapatnam

Visakhapatnam is also called as vijag. The city is having a population of around 17 lakhs and literacy rate 81.79%. This city is having better connectivity with every mode of transport. this city is having 2 ULB'S namely GVMC and VUDA. This city has a sex ratio of 987 This city is also called as port city of Andhra Pradesh. There are various visiting places in this city such as Khailash Giri and Aruku Valley due to which this city is generating the economy for its state. Various industries is also located such as Bharat heavy plates and vessels, Hindustan Shipyard . This city is ranked 8th in smart city rankings. Bus is one of the major mode of public transport in this city and it is been operated by APSRTC. It is expected that there around 600 buses running throughout the city. The major road network in this city is ranging around 130 km and the total road length is about 1000 km.

Although the city Visakhapatnam is lacking in some measures, the ULB'S are having a vision that to be fulfilled by 2025. This is leading the city into best figures in terms of basic urban services. But the main concern and major drawback of this city is the ground water level which is degrading day to day this may lead to serious water crisis (as we have seen in Cape town). So government should take proper precautions and plan accordingly for the betterment of the citizens.



References:

- Cities Alliance. January 2012. THE CDP OF VISAKHAPATNAM: retrieved from http://documents.worldbank.org/curated/en/195691468042841007/City-developmentplan-greater-Visakhapatnam
- _Dara , Baiargi, Gelaye. june 2017. A STUDY ON MUNICIPAL SOLID WASTE MANAGEMENT IN VISAKHAPATNAM CITY. India ,Ethiopia , retrieved from http://www.journalijar.com/article/18023/a-study-on-municipal-solid-wastemanagement-in-visakhapatnam-city./
- USAID. November 2015. RAPID ASSESSMENT OF WATER SUPPLY :CITY OF VISAKHAPATNAM. US, India, retrieved from https://www.issuelab.org





Soli



•Collected Solid waste per capita

- Total waste generated = 750
- Total area is covered =65%.



D.Srikanth UMG18005

B.Tech – Electronics and Communication Jr.Trainee – Genex Software Solutions

Xavier School of Human Settlements

Xavier University Bhubaneswar







